

Rockwall County Planning Consortium Report

June 2017

PROJECT STATUS UPDATES

•	FM 3549/IH 30 Interchange	page 2
•	FM 3549	page 4
•	FM 740 South	
•	FM 552	page 8
•	SH 276	
•	IH 30 Ramp Reversal	page 11
•	Recent RTC Actions	page 13
•	SH 66 Interim	
•	SH 66 Ultimate	
•	FM 549	page 17
•	SH 66/Dalrock, Rowlett	page 18
•	SH 205 North	page 19
•	SH 205 Middle	page 20
•	SH 205 South	page 21
•	IH 30 Corridor Study: Bass Pro to Dalrock	page 22
•	IH 30 Corridor Study: Dalrock to Horizon.	page 23
•	IH 30 Corridor Study: FM 740 to FM 2642	page 24
•	Rockwall County Thoroughfare Plan	

The most recent version of the consortium report is available on the Rockwall County website: www.RockwallCountyTexas.com/279/Road-Consortium

FM 3549 Interchange				
CSJ:	0009-12-072	Schematic Approval:	February 2012	
Limits:	FM 3549 at IH 30	IAJ Approval:	February 2012	
Construction Cost:	\$32,822,301	100% Plans:	June 2014	
Project Description:	Development and construction of an interchange at IH 30 and FM 3549	Environmental Clearance:	March 19, 2013	
		ROW Acquisition Begins:	January 2014	
Commissioner:	Cliff Sevier, Precinct 1	ROW Acquisition Complete:	December 22, 2014	
Firm:	CP&Y	Utility Relocations Begin:	September 2014	
Key Firm Contact:	Robin Handel	Utility Relocations Complete:	February 2017	
TxDOT Contact:	Brenda Callaway, Juan Paredes	Let Date:	February 9, 2016	
Funding:	Pass-through financing	Construction Completion:	August 2018	

Current Status:

- **Utility Relocations:** All utilities are clear.
- **PS&E:** Received approval to let project under TxDOT 2004 specifications.
- **Construction:** Project was re-let on February 9, 2016. Project was awarded to Sema Construction, with a low bid of \$32,882,301.00. There are 600 working days and 24 months of barricades. Preconstruction meeting was held on August 24, 2016. Construction began on September 6, 2016. See attached TxDOT construction report.
- **Funding:** Project selected for pass-through financing. The PTF agreement was executed on May 10, 2013, and the initial payment of \$4,418,000.00 was made by Rockwall County on June 25, 2013. Payment of \$22,037,679.37 was transmitted to TxDOT in September 2014. Payment of \$2,697,499.67 was approved on February 25, 2015. Payment of \$4,372,697.99 was transmitted to TxDOT on June 28, 2016.

TxDOT Monthly Project Report for the Rockwall Consortium

Date of report: June 26, 2017

Report prepared by: Juan A. Paredes, P.E.

Project: **PTF 2015(062)** CSJ: **0009-12-072**

Highway: IH 30 at FM 3549 Limits: IH 30 at FM 3549

Contractor: SEMA Construction, Inc.

TxDOT Project Engineer: Juan A. Paredes, P.E.

TxDOT Project Manager: Adam Clements Phone: (972) 962-3617

Contractor's Superintendent: Torrey Ash

Date Work Began: September 6, 2016 Anticipated Completion Date: August 2018

Current (June) activities: Continue construction of culverts and drainage items. Continue grading and lime treating subgrade for frontage roads. Continue placement of asphalt for frontage roads. Started placement of concrete paving on frontage roads. Finished construction of detour for IH 30 main lanes. Continue grading and lime treating subgrade for westbound IH 30 exit ramp and eastbound IH 30 entrance ramp. Started pavement markings and moving barrier for traffic switch of IH 30 main lanes.

Narrative description of last month's (May) activities: Continue construction of culverts and drainage items. Continue grading and lime treating subgrade for frontage roads. Started placement of asphalt for frontage roads. Continue construction of detour for IH 30 main lanes. Started grading and lime treating subgrade for westbound IH 30 exit ramp and eastbound IH 30 entrance ramp.

Narrative description of activities planned for next month (July): Continue construction of culverts and drainage items. Continue grading and lime treating subgrade for frontage roads. Continue placement of asphalt and concrete paving on frontage roads. Finish grading and lime treating subgrade for westbound IH 30 exit ramp and eastbound IH 30 entrance ramp. Start and finish placement of asphalt and concrete paving on westbound IH 30 exit ramp and eastbound IH 30 entrance ramp. Finish pavement markings and moving barrier for traffic switch of IH 30 main lanes. Start removal of existing eastbound main lanes.

Traffic issues: None

Plans for changes in traffic patterns: IH 30 westbound was shifted north onto its detour paving this month. Early next month the IH 30 eastbound traffic will be shifted onto the detour paving and switched to the existing IH 30 westbound pavement.

Item(s) of work currently controlling project completion: Lime treating subgrade, asphalt paving, and concrete paving.

Other items of significance: None

FM 3549				
CSJ:	1015-01-023	Schematic Approval:	December 3, 2015	
Limits:	IH 30 to north of SH 66	Environmental Approval:	March 8, 2016	
Estimated construction cost:	\$9,992,858	100% Plans to Austin:	Spring 2018	
Project Description:	Widen existing 2-lane rural facility to a 4-lane urban roadway	ROW Acquisition Began:	February 2016	
Commissioner:	Cliff Sevier, Precinct 1	ROW Acquisition Complete:	July 2017	
Firm:	Atkins	Utility Relocations Begin:	August 2017	
Key Firm Contact:	Chris Hocate/Tara McDonald	Utility Relocations Complete:	June 2018	
TxDOT Contact:	Helen Tran	Anticipated Project Let Date:	April 2018	
Funding:	Proposition 1	DCIS Let Date:	August 2018	

- **DGNO Railroad Exhibit A:** Atkins completed and submitted the railroad scope of work to TxDOT on April 10, 2015, for TxDOT to coordinate with DGNO Railroad. TxDOT submitted RR Exhibit A to DGNO RR on April 28, 2016. Railroad agreement sent to DGNO on January 15, 2017, for review and approval. Received the signal layout and estimate for the railroad construction on March 7, 2017. Plans were reviewed by the Rail Safety Division in Austin in April. Revisions were requested. TxDOT submitted the revised agreement to DGNO RR and is awaiting execution.
- **PS&E:** Atkins added median cuts at locations discussed in meeting with TxDOT, City of Rockwall, and City of Fate. Atkins is adding median cuts. The City of Rockwall has requested some changes to the drainage design to accommodate a 16" waterline adjacent to the project. The southern culvert of the project is being shifted south to accommodate some proposed improvements on Parcel 9. Updates to drainage design will be made in front of Eastridge Church based on ROW negotiations. Surveyors working to provide updated survey data. Atkins is working toward completion of 95% plans and plans to submit to TxDOT for review at the end of July.
- Supplemental Agreement #4 with Atkins to provide for additional survey, drainage, plan modification, driveway design, and ROW revisions was approved by commissioners court on June 27, 2017.
- ROW: Total number of parcels is 39; 0 in process of being appraised; 2 in negotiations; 0 in ED; and 37 closed. Parcel 9 is being revised to reflect the area donated to the City of Fate by plat for the Compass Self Storage Facility. All ED hearings are completed.
- **Utility Coordination:** Level B SUE is available. Extent of required relocations is being determined.
 - New ROW overlaps a portion of NTMWD's 50' easement, which contains 84" pipe. NTMWD will leave pipe in place, but NTMWD spacing guidelines limit the utility installations in the vicinity of the 84" line to no closer than 5'.
 - City of Rockwall will revise their relocation plans with respect to the NTMWD's 5' spacing requirement where necessary and then apply for UIR permit. Plans were submitted on February 28, 2017. Permit approved March 31, 2017, on the condition that relocation construction does not begin before June 1, 2017. Will begin in July (all ROW will be acquired by then).

- Oncor and FEC estimated duration for relocation construction is 90 120 days. Anticipate start of relocations in August. FEC has provided Area Office with rough draft of relocation plans; also waiting for ROW department to relocate Exxon sign conflicting with proposed aerials.
- Atmos anticipates 60 to 90 days of construction time; October 2017 is the earliest month that they can start relocating. Engineering consultant is still working on plans but expects to apply for permit application in July.
- Blackland WSC and their consultant DBI Engineers are designing their plans. They are working with Dallas District Utility Group for reimbursement. Estimated duration of relocation construction is 90 120 days. Consultant has distributed plans to client Blackland WSC for review and also to TxDOT Area Office on June 8, 2017. Once all comments have been addressed and reimbursement package is complete, Blackland expects to begin relocations in October and be complete in January 2018.
- AT&T is still working on relocation plans; expects to determine relocation schedule and apply for permit in August.
- Suddenlink is expected to submit relocations plans into the UIR in August 2017. Estimated duration of relocation construction is 60 120 days. All aerial facilities on FEC poles; therefore, will only be able to relocate once FEC is complete.
- Sprint is working on relocation plans. Possible start of relocations beginning in September.
- City of Fate clear
- Connextions Telcom clear
- All utilities requiring relocations have been notified to have plans and an approved permit by September 2017, to begin relocation construction immediately after all ROW has been acquired, and to be complete by June 2018. Owners have been made aware that relocations may need to be complete before April 2018 if anticipated letting ate will be April 2018.

FM 740 South				
CSJ:	1014-03-049 & 1091-04-023	Schematic Approval:	May 2012	
Limits (From):	FM 1140 North	CE Approval:	November 2012	
(To):	FM 1140 South	100% Plans Completed:	April 1, 2013	
Estimated construction cost:	\$12,967,453	ROW Acquisition Begins:	November 2012	
Project Description:	Widen existing 2-lane facility to a 4-lane divided urban roadway	ROW Acquisition Complete:	August 2014	
Commissioner:	Lee Gilbert, Precinct 2	Utility Relocations Begin:	June 2014	
Firm:	Lochner	Utility Relocations Complete:	April 2016	
Key Firm Contact:	Greg Delgado	Project Let:	August 6, 2013	
TxDOT Contact:	Brenda Callaway/Juan Paredes	Construction Start Date:	July 20, 2015	
Funding:	Proposition 12	Anticipated Project Completion:	December 2017	

• **Construction:** Project let on August 6, 2013. Contract was awarded to Ed Bell Company with a low bid of \$12,967,453.00. There was a 270-day delayed start in the construction contract to allow for right-of-way acquisition and utility adjustments. Contractor began work on July 20, 2015. See attached construction report.

TxDOT Monthly Project Report for the Rockwall Consortium

Date of report: June 26, 2017

Report prepared by: Juan A. Paredes, P.E.

Project: C 1014-3-49 CSJ: 1014-03-049, etc.

Highway: FM 740

Limits: From FM 1140 North to FM 1140 South

Contractor: Ed Bell Construction Co.

TxDOT Project Engineer: Juan A. Paredes, P.E.

TxDOT Project Manager: Charles Neal Phone: (972) 962-3617

Contractor's Superintendent: Mike Bridges

Date Work Began: July 20, 2015

Anticipated Completion Date: December 2017

Current (June) activities: Completed excavation and placing pipe for phase 3 of construction from FM 550 to FM 740/FM 1140 RT of centerline and started placing flexbase. Traffic switch completed on June 7, 2017, from just north of FM 550/FM 549 intersection to the north limit for phase 3 of construction. Started excavation for future FM 740 southbound lanes north of FM 550/FM 549 to north limit. Continue placing storm drainage for Phase 3 of construction. Started construction of MSE Wall A.

Narrative description of last month's (May) activities: Start excavation and placing pipe for phase 3 of construction from FM 550 to FM 740/FM 1140 RT of centerline. Complete placing concrete in remaining intersections and driveways north of FM 550. Placed sidewalk on northbound side of FM 740 from FM 550/FM 549 to north FM 1140. Excavated Hubbard Drive and placed concrete pavement.

Narrative description of activities planned for next month (June): Start the tie in on the south side of FM 550 to the new FM 550 alignment. Continue excavation for future FM 740 southbound lanes north of FM 550/FM 549 intersection. Continue placing storm drainage for Phase 3 of construction. Continue working on MSE Wall A. Placing hotmix from FM 550 to FM 740/FM 1140 right of centerline. Start placing sod throughout project.

Traffic issues: None

Plans for changes in traffic patterns: None

Item(s) of work currently controlling project completion: Placing storm drainage and excavation of existing roadway.

Other items of significance: None

FM 552			
CSJ:	1017-01-015	Schematic Approval (District):	June 2018
Limits:	SH 205 to SH 66	EA Approval:	December 2019
Estimated construction cost:	\$46 million	100% Plans Complete:	November 2021
Project Description:	Widen existing 2-lane facility to a 4-lane divided urban roadway	ROW Acquisition Begins:	February 2019
Commissioner:	Cliff Sevier, Precinct 1	ROW Acquisition Complete:	December 2021
TxDOT Project Manager:	Denise Lunski	Utility Relocations Begin:	December 2021
Firm:	HNTB	Utility Relocations Complete:	December 2022
Key Contact:	Dan Chapman	Let Date:	March 2023

- ENV: HNTB has completed initial environmental data collection and submitted a Draft Environmental Constraints Map to TxDOT Dallas for review. The Public Meeting was held on April 10, 2014. HNTB submitted comment responses to TxDOT on May 27, 2014. HNTB submitted revised Public Meeting Summary to TxDOT District and ITS on November 19, 2014.
- **Schematic:** HNTB submitted the revised hydraulic report and schematic to TxDOT District Office on October 3, 2013. HNTB received additional comments on the hydraulic report from TxDOT District Office on October 10, 2013, and revised the hydraulic models and provided clarification on October 10, 2013.
- HNTB received the updated topographic survey from TxDOT along FM 552, and it is currently under review by design staff. Design criteria for project has been updated to current design standards, and HNTB has begun developing proposed alternative sections for the 4-lane facility. All project task leads will visit the site to document existing field conditions.
- HNTB held a project kick-meeting at TxDOT on June 13, 2017, in which design criteria, typical section alternatives, environmental constraints map, SH 66 intersection approach, and next project steps were reviewed. HNTB began developing draft plan view concept of the proposed 4-lane section with raised center median.
- **ROW:** HNTB has submitted to the county a current ROE status map graphically documenting ROE letter responses along the corridor.
- Other: AFA was executed by Rockwall County Commissioners Court on Tuesday, May 8, 2012. The AFA was executed by TxDOT on June 12, 2012.

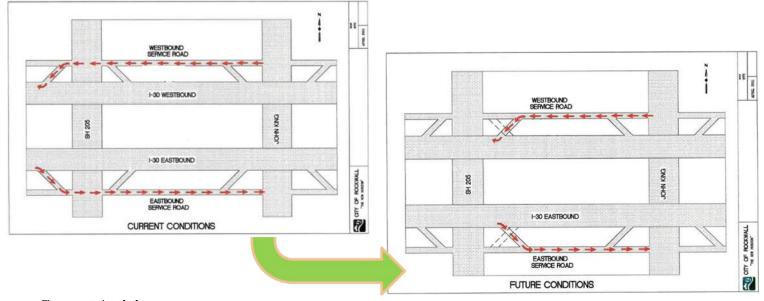
SH 276				
CSJ:	1290-02-017	Schematic Approval:	July 9, 2015	
Limits:	SH 205 to FM 549	Environmental Clearance:	February 24, 2016	
Estimated construction cost:	\$17,268,421	100% Plans to Austin:	December 2017	
Project Description:	Widen existing 2-lane facility to a 4-lane divided urban roadway	ROW Acquisition Began:	January 2016	
Troject Description.		ROW Acquisition Complete:	January 2017	
Commissioner:	Dennis Bailey, Precinct 3	Utility Relocations Began:	January 2017	
Firm:	CH2MHill	Utility Relocations Complete:	December 2017	
Key Contact:	Will Barresi/Lukas Easterling	Anticipated Project Let Date:	February 2018	
TxDOT Contact:	Ali Taheri	DCIS Let Date:	February 2018	
Funding:	\$14M in Proposition 1	Construction Complete:	*	

- **PS&E:** A preliminary 100% plan set was submitted on November 26, 2015.
- **ROW:** All ROW has been acquired.
- **Utility Coordination:** Atmos and City of Rockwall have performed their own Level A analysis and have submitted information to TxDOT to supplement CH2MHill's conflict analysis. CH2MHill submitted utility conflict analysis on June 23, 2016.
 - Level A information available.
 - City of Heath determined that 24" waterline from SH 205 and Townsend Drive will not be in conflict with proposed storm sewer.
 - Meeting at District on September 23, 2016, concluded that portions of the privacy walls will be removed by TxDOT. TxDOT met with Oncor and FEC on October 3, 2016. Oncor and FEC will place stakes for proposed location of new poles to allow TxDOT to verify that no conflicts will occur with proposed drill shafts for noise walls once all pertinent existing developer walls have been removed. All existing privacy walls have been removed as of December 13, 2016. Oncor and FEC were notified on December 13, 2016, to begin staking proposed pole locations.
 - Oncor permit approved on April 12, 2017. Oncor expects to be complete with relocations on or before September 5, 2017. Oncor has not yet begun relocations. Expecting response from Oncor regarding possible start date by end of June/first week of July.
 - FEC estimates 60 to 90 days of construction time. FEC submitted pans into UIR on May 1, 2017, and plans were approved on May 10, 2017. FEC began installing new poles west of Wildrose Drive during the week of June 5 and expects to be complete by September.
 - City of Rockwall has an approved relocation permit. Construction began week of March 6, 2017. Relocations are expected to be completed in August.
 - Atmos has an approved relocation permit and expects to be completed on or before September 25, 2017. Atmos began relocations in May and expects to be complete at end of July.
 - AT&T estimated duration of relocation is 90 days. AT&T is critical path due to vast web of buried communication facilities, including "VRADS" (video-ready access device).

CH2MHill received survey shots from AT&T on their utilities at Stableglen and SH 276. CH2MHill provided two alternatives to TxDOT for the revision of the proposed sidewalk in this area to avoid impacts. CH2MHill will move the sidewalk toward the noise wall to avoid AT&T ground box and will revise the plan set accordingly. Submitted preliminary/complex plans to Area Office. Relocation schedule TBD pending comments and revisions prior to applying for permit.

- Charter Communications and Zayo have mostly aerial facilities and are dependent on Oncor and FEC to be completely relocated; estimated duration of relocation construction is 30 days. They were given a copy of Oncor plans on April 18, 2017, and are on notice to begin producing relocation plans accordingly.
 Both are aware that relocations need to be complete by the end of October 2017.
- Connextions Telcom, RCH WSC, Blackland WSC, and Sprint are clear of construction.

IH 30 Ramp Reversal Project			
CSJ:	0009-12-214	Schematic Approval:	March 10, 2016
Limits:	From SH 205 to John King	CE Approval:	March 10, 2016
Construction Cost:	\$3,485,857	100% Plans:	January 11, 2016
	The proposed project will replace existing	ROW/Utility Relocations Begin:	NA
Project Description:	westbound exit ramp from IH 30 with an entrance ramp and replace the existing eastbound entrance ramp east of SH 205 with an exit ramp	ROW/Utility Relocations Complete:	NA
Commissioner:	David Magness, Precinct 4	Project Let Date:	April 6, 2016
Firm:	HDR	Construction Start:	July 5, 2016
TxDOT Contact:	Brenda Callaway/Juan Paredes	Construction Complete:	August 2017



• **Construction:** Project let on April 6, 2016. The contract was awarded to Ed Bell Construction with a low bid of \$3,485,857.41, 18.56% over the estimate. There are 155 working days and 6 months of barricades. See attached construction report.

TxDOT Monthly Project Report for the Rockwall Consortium

Date of report: June 26, 2017

Report prepared by: Juan A. Paredes, P.E.

Project: CC 9-12-214 CSJ: 0009-12-214

Highway: IH 30

Limits: From SH 205 to John King Blvd.
Contractor: Ed Bell Construction Company

TxDOT Project Engineer: Juan A. Paredes, P.E.

TxDOT Project Manager: Adam Clements Phone: (972) 962-3617

Contractor's Superintendent: Mike Bridges

Date Work Began: July 5, 2016

Anticipated Completion Date: August 2017

Current (June) activities: Continue punch list items and establish vegetation.

Narrative description of last month's (May) activities: Continue punch list items and establish vegetation.

Narrative description of activities planned for next month (July): Continue punch list items and establish vegetation. Start work on change order to modify illumination.

Traffic issues: None

Plans for changes in traffic patterns: None

Item(s) of work currently controlling project completion: Punch list items and vegetation establishment. Completing illumination work.

Other items of significance: Illumination change order has been processed.

Regional Transportation Council Updates

Current Activity:

There were no items on the June RTC agenda to discuss.

SH 66 Interim Project			
CSJ:	0009-04-061; -065	Schematic Approval:	November 2015
Limits:	From SH 205 to county line	Environmental Clearance:	-065: November 20, 2015/-061: January 12, 2016
Construction Cost:	\$15,872,363	100% Plans:	January 2016
Project Description:	Rehabilitate existing 2-lane facility, widen shoulders, and add turn lanes at various intersections	ROW Acquisition Began:	April 2016
Commissioner:	David Magness, Precinct 4	ROW Acquisition Complete:	February 2017
Firm:	Halff	Utility Relocations Complete:	August 2017
Key Firm Contact:	Mike Romanowski, Chad Gardiner	Let Date:	March 2, 2016
TxDOT Contact:	Brenda Callaway/Juan Paredes	Construction Complete:	March 2019

- **PS&E:** Halff submitted 100% PS&E plans on January 5, 2016. TxDOT contacted Halff regarding 2 existing culverts that are damaged and need replacement. Halff is developing plans now for the replacement of these culverts. On April 24, 2017, Halff submitted new sheets and updated quantities for replacing 2 existing culverts that have been damaged and need repairs.
- **Utilities:** Utilities in conflict include AT&T, Connextions Telcom, North Texas Municipal Water District, Charter Communications, Oncor Electric Delivery, Farmers Electric, and City of Fate. Anticipate no effect on construction.

City of Fate: Complete AT&T: Complete

NTMWD: Utility contractor defaulted. The surety company is arranging for another contractor to finish the NTMWD relocation work. NTMWD board action on May 25, 2017: NTMWD expects to resume work in July and be complete in mid-October 2017. Relocation at Dismore is outside TxDOT ROW and should be clear; and relocation at FM 552 is substantially complete.

- **ROW:** Complete
- Railroad: 1. DGNO crossing at SH 66/FM 551: Agreement was approved on April 18, 2017. 2. DGNO crossing at SH 66/Erby Campbell: A draft agreement for the signal pre-emption required due to the proximity of the DGNO was sent to the railroad on April 11, 2017. TxDOT received revised railroad layouts and estimates from DGNO on May 22, 2017. Agreement is being finalized.
- **Construction:** The project let on March 2, 2016. The project was awarded to APAC with a low bid of \$15,872,363.00. There are 505 working days and 24 months of barricades. Construction began on March 22, 2017. See attached TxDOT construction report.
- Other: AFA with TxDOT was approved by commissioners court on April 26, 2016. Payments for construction and ROW were transmitted to TxDOT on June 14, 2016. Traffic signal is warranted at SH 66 and Erby Campbell but will not be authorized for installation until the turn lanes on this project are constructed. TxDOT is developing signalized intersection plans at SH 66 and Erby Campbell Blvd for inclusion into the interim project. Halff provided TxDOT with interim design files for their coordination.

TxDOT Monthly Project Report for the Rockwall Consortium

Date of report: June 26, 2017

Report prepared by: Juan A. Paredes, P.E.

Project: C 0009-4-61; -65 CSJ: 0009-04-061; -065

Highway: SH 66

Limits: From SH 205 to County Line Contractor: Texas Bit (formerly APAC)

TxDOT Project Engineer: Juan A. Paredes, P.E.

TxDOT Project Manager: Charles Neal Phone: (972) 962-3617

Contractor's Superintendent: Jimmy Saebella

Date Work Began: March 20, 2017

Anticipated Completion Date: March 2019

Current (June) activities: Continue tree trimming and prepping ROW going east. Completed widening on the westbound side from 2 miles east of Rockwall working towards Rockwall. Continue with structural widening and removing existing driveways throughout project. Start constructing new driveways throughout project. Place 2-inch overlay from Rockwall end to 2 miles east after widening was completed. Milled existing roadway from 2 miles east of Rockwall end to FM 1138 and started roadway widening.

Narrative description of last month's (May) activities: Continue tree trimming and prepping ROW going east. Completed widening of roadway from Rockwall end of project to approximately two miles east on the eastbound side. Started widening on the westbound side from 2 miles east of Rockwall working towards Rockwall. Continue with structural widening throughout project. Continue removing existing driveways throughout project.

Narrative description of activities planned for next month (July): Continue tree trimming and prepping ROW going east. Continue with structural widening throughout project. Continue removing existing driveways and start constructing new driveways throughout project. Start constructing right-turn lane on SH 66 going south to John King Boulevard. Complete mill and overlay at John King Blvd. Continue roadway widening from 2 miles east of Rockwall end of project to FM 1138.

Traffic issues: None

Plans for changes in traffic patterns: None

Item(s) of work currently controlling project completion: Widening of roadway.

Other items of significance: None

SH 66 Ultimate Project				
CSJ:	0009-04-060; 0009-04-064; 0009-05-012	Public Meeting:	February 28, 2013	
Limits:	SH 205 to county line	Schematic Approval:	*	
Estimated construction cost:	\$120.5 million	Environmental Clearance:	*	
Project Description:	Widen existing 2-lane facility to a 4-lane divided urban roadway	ROW Acquisition Begins:	*	
Commissioner:	David Magness, Precinct 4	ROW Acquisition Complete:	*	
Firm:	Halff	Utility Relocations Complete:	*	
Key Firm Contact:	Mike Romanowski, Chad Gardiner	Let Date:	*	
TxDOT Contact:	Nancy Peron	Construction Complete:	*	

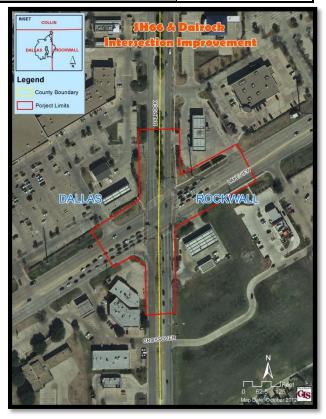
- On March 26, 2013, Royse City Council passed a resolution calling for the county to reconsider the Texas 66 couplet alignment incorporating Church Street as the westbound lanes of SH 66. Royse City mayor will be providing a letter to Rockwall County Commissioners Court requesting that SH 66 proposed improvements end at Erby Campbell Boulevard. At this time, the city is unable to secure support for a preferred alignment between Erby Campbell and FM 1777. Halff updated the February 28, 2013, Public Meeting Summary and Analysis document to incorporate feedback from Royse City and submitted the revised document to TxDOT on May 21, 2013.
- Halff coordinated with Atkins and TxDOT regarding the design of the SH 66/FM 3549 intersection.
- ENV: Halff has completed field surveys and preliminary data reports to determine potentially historic properties along SH 66. A public meeting was held on February 28, 2013. Efforts related to the final development of the EA document are on hold until further notice.
- **Schematic:** Halff verified that the proposed FM 3549 improvements are facilitated by the SH 66 proposed improvements.
- ITS met with Royse City regarding SH 66 Ultimate. City has requested extending limits of EA to FM 1777.
- Halff reviewed the draft NCTCOG 2040 MTP update and provided comments to TxDOT regarding the ultimate plan for SH 66.
- Halff coordinated with TxDOT regarding railroad agreements required for the ultimate and interim
 projects. Provided TxDOT with summary of ultimate improvements included in the 2040 MTP
 updates and updated Rockwall County Thoroughfare Plan. Provided ITS with alternatives analysis
 exhibits developed for the ultimate project.

FM 549				
CSJ:	1015-01-024	Schematic Approval:	April 2018	
Limits:	SH 276 to SH 205	EA Approval:	April 2019	
Estimated construction cost:	\$17,859,194	100% Plans to Austin:	April 2022	
Project Description:	Widen existing 2-lane rural facility to a 4-lane urban roadway	ROW Acquisitions Begin:	April 2019	
Troject Description.		ROW Acquisition Complete:	April 2021	
Commissioner:	Dennis Bailey, Precinct 3	Utility Relocations Begin:	April 2021	
Firm:	Dannenbaum	Utility Relocations Complete:	April 2022	
Key Firm Contact:	Danny Everett	Anticipated Project Let Date:	June 2022	
TxDOT Contact:	Denise Lunski	DCIS:	June 2022	

- Schematic: City of Rockwall requested that the cross drainage culverts be upsized to convey a 100-year design storm. Dannenbaum upsized all of the cross drainage structures to a 100-year storm. The Rockwall City Council approved the city paying for the estimated increase in cost for the upsizing.
- TxDOT provided comments on schematic. Dannenbaum addressed comments and resubmitted the schematic. TxDOT Dallas District provided comments on schematic resubmittal on December 15, 2016.
- Dannenbaum updated the hydraulic report and submitted report for TxDOT review on December 22, 2016.
- Dannenbaum submitted the schematic electronically to TxDOT on February 25, 2017.
- Awaiting updated FEMA flood plain data to finish hydrology and hydraulics analysis and complete hydraulic report.
- Dannenbaum submitted schematic, hydraulic report, and cross sections on June 16, 2017, for District review. Anticipate comments from TxDOT in early August.
- ENV: Revised environmental constraints report was submitted to TxDOT on May 20, 2015, for final approval. Public meeting was held on December 10, 2015, at the Rockwall County Courthouse. Dannenbaum submitted the Public Meeting Summary on February 23, 2016. Sub-consultant has completed their delineation and is finalizing the Scope Development Tool. Submitted for TxDOT review in March 2017. TxDOT has asked the design team to hold the SDT until the schematic is approved.
- **PS&E:** Will be responsible for providing the PS&E once the schematic has been approved.
- ROW: Pending Environmental Clearance and the development of the ROW Map.
- **Utility Coordination:** Finalized field work for the SUE throughout the corridor. Electronic files have been completed for the SUE. SUE sheets are being finalized for submittal to TxDOT for review.

SH 66 and Dalrock Intersection Improvements				
Limits:	At Dalrock Road	Environmental Clearance:	*	
Estimated construction cost:	\$2,518,345	100% Plans:	*	
	Improve existing intersection to urban	ROW Acquisitions Begin:	*	
Project Description:	intersection with additional left-turn and right-turn lanes	ROW Acquisition Complete:	*	
Commissioner:	Lee Gilbert, Precinct 2	Utility Relocations Begin:	*	
Firm:	Rowlett, Shawn Poe/ Lee Engineering, Kelly Parma	Utility Relocations Complete:	*	
TxDOT Project Manager:	Ali Taheri	Anticipated Project Let Date:	*	

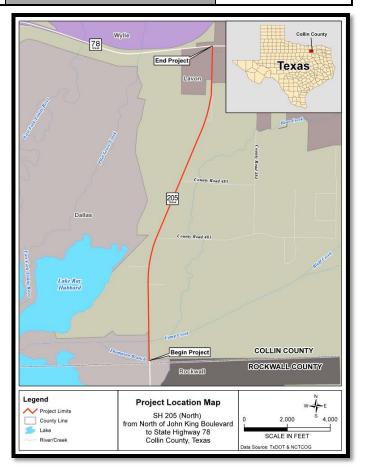
- Lee Engineering is working to produce ROW acquisition documents and has begun coordination with franchise utilities in the area.
- Lee Engineering provided to the city a revised scope to address the federal funding component of the project. Awaiting approval of scope before addressing and incorporating TxDOT comments. Rowlett City Council approved the revised scope on August 2, 2016. Lee Engineering has begun work on the modification of the engineering plans to meet federal standards.
- Rowlett met with Lee Engineering on September 20, 2016, to discuss next efforts. Plan to meet with TxDOT to discuss previous plan review comments, TxDOT requirements for potential Proposition 7 funding, and the anticipated schedule for completion of design. Rowlett anticipates and will begin planning for a local agency bid.



- Lee Engineering submitted the 30% schematic plan set according to TxDOT specifications. Lee Engineering has initiated the environmental documentation. The 60% plan set will be submitted upon approval of the schematic.
- TxDOT initiated traffic counts and projections in December 2016. The TxDOT scope development tool was submitted by Lee Engineering in December 2016. Traffic counts received from TxDOT on March 8, 2017. Lee Engineering to revise schematic per APD checklist and include traffic on revised schematic then resubmit to TxDOT for review.
- A meeting with COG, TxDOT, Rowlett, and ITS to discuss funding, project efforts, and TxDOT requirements was held on May 22, 2017. TxDOT will let the project since the intersection is in the state highway system. TxDOT will fund internal design review costs at 100%. TxDOT will perform ENV work.

SH 205 North				
CSJ:	0451-03-013	Schematic Approval:	November 2017	
Limits:	From North of John King Boulevard to SH 78	Environmental Approval:	March 2018	
Estimated construction cost:	*	100% Plans to Austin:	September 2019	
Project Description:	Widen from 2-lane rural to 4-lane urban divided with	ROW Acquisitions Begin:	October 2020	
Project Description.	allowance for ultimate 6 lanes	ROW Acquisition Complete:	*	
Firm:	Halff	Utility Relocations Begin:	*	
Key Firm Contact:	Matt Craig/Jeremy McGahan	Utility Relocations Complete:	October 2021	
TxDOT Contact:	Nancy Peron	Anticipated Project Let Date:	December 2021	

- **Schematic:** Halff submitted the 60% schematics for the north section on November 9, 2016. Schematic is under review at TxDOT. Halff received comments on the 60% schematic and is addressing them. VE study for the project was held June 13 15, 2017. The 90% schematic was submitted on June 27, 2017.
- Environmental: Public meetings to discuss the project were held on July 7 and 12, 2016, at Rockwall and Terrell respectively. Halff has received approximately 800 written comments from the public meeting. Halff finalized the public meeting summary and analysis report and submitted to TxDOT on October 28, 2016.



SH 205 Middle			
CSJ:	0451-01-053	Schematic Approval:	November 2017
Limits:	From north of FM 549 to north of John King Boulevard	Environmental Approval:	September 2018
Estimated construction cost:	*	100% Plans to Austin:	September 2019
Project Description:	Widen from 2-lane rural to 4-lane urban divided with	ROW Acquisitions Begin:	October 2020
	allowance for ultimate 6 lanes	ROW Acquisition Complete:	*
Firm:	Halff	Utility Relocations Begin:	*
Key Firm Contact:	Matt Craig/Jeremy McGahan	Utility Relocations Complete:	October 2021
TxDOT Contact:	Nancy Peron	Anticipated Project Let Date:	December 2021

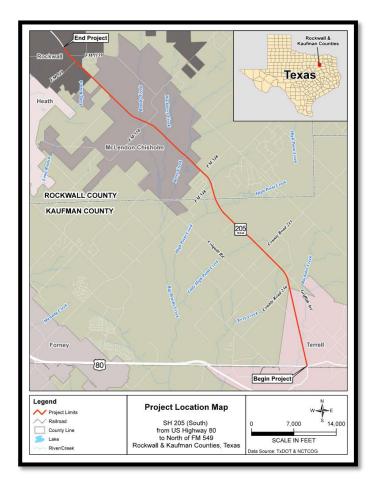
- Schematic: Halff has completed the alternatives analysis for the middle segment. TxDOT met with City of Rockwall on January 18, 2017, to confirm the John King alignment as the locally preferred alternative. Halff is coordinating with TxDOT to begin advancing this segment. Halff has begun development of the schematic along John King. VE study for the project was held June 13 15, 2017. Awaiting aerial topo from TxDOT. Upon receipt, Halff will move forward on design.
- Environmental: Public meetings to discuss the project were held on July 7 and 12, 2016, at Rockwall and Terrell respectively. Halff has received approximately 800 written comments from the public meeting. Halff finalized the public meeting summary and analysis report and submitted to TxDOT on October 28, 2016.
- A public meeting was held in Rockwall on March 30, 2017. There were 262 in attendance. Halff has developed a summary and analysis and submitted to TxDOT.
- Rockwall County

 | Fate | Collin County | Rockwall | Rockwall County | Rockwall Coun

• Halff has sent out right-of-entry letters to adjacent property owners on the southern project for purposes of field surveying work associated with design efforts.

SH 205 South			
CSJ:	0451-01-053 (Rockwall County segment); 0451-02- 028 (Kaufman County segment)	Schematic Approval:	November 2017
Limits:	From US 80 to north of FM 549	Environmental Approval:	June 2018
Estimated construction cost:	*	100% Plans to Austin:	September 2019
Project Description:	Widen from 2-lane rural to 4-lane urban divided with allowance for ultimate 6 lanes	ROW Acquisitions Begin:	October 2020
		ROW Acquisition Complete:	*
Firm:	Halff	Utility Relocations Begin:	*
Key Firm Contact:	Matt Craig/Jeremy McGahan	Utility Relocations Complete:	October 2021
TxDOT Contact:	Nancy Peron	Anticipated Project Let Date:	December 2021

- Schematic: Halff submitted the 90% schematics for the south section of the project on December 9, 2016. VE study for the project was held June 13 15, 2017. TxDOT is reviewing 90% schematic.
- Environmental: Public meetings to discuss the project were held on July 7 and 12, 2016, at Rockwall and Terrell respectively. Halff has received approximately 800 written comments from the public meeting. Halff finalized the public meeting summary and analysis report and submitted to TxDOT on October 28, 2016.
- Adjacent property owners on the southern project for purposes of field surveying work associated with design efforts.



IH 30 Corridor Study: Bass Pro to Dalrock/Bayside Interchange

CSJ:	0009-11-238; 0009-11-241	Schematic Approval:	January 2018
Total Project Limits:	From Bass Pro to Dalrock	Environmental Approval:	-241 : Fall 2018 -238 : March 2019
Estimated construction cost:	\$147.1 million	100% Plans to Austin:	*
Project	0009-11-238: main lanes widening (inside shoulder)	ROW Acquisition Begins:	-241 : Fall 2018 -238 : March 2019
Description:	0009-11-241: Construction of frontage roads, Bayside Interchange and Dalrock Overcrossing	ROW Acquisition Complete:	-241 : Fall 2019 -238 : March 2020
Firm:	Brown & Gay	Utility Relocations Begin:	-241 : Fall 2019 -238 : March 2020
Key Firm Contact:	Wes McClure	Utility Relocations Complete:	-241 : Fall 2020 -238 : March 2021
TxDOT Contact:	Grace Lo	Anticipated Ready to Let Date:	-241 : Fall 2020 -238 : March 2021

- VE workshop held the week of February 6, 2017. TxDOT is reviewing some options recommended during the VE workshop. Meetings with cities of Rockwall, Fate, and Royse City to review the revised schematic occurred on March 3, 2017.
- Brown & Gay submitted the 60% schematic for review on April 10, 2017.
- Public meetings were held in Royse City on April 27, 2017, and City of Rockwall on May 4,
 - 2017. There were 47 in attendance at the public meeting held in Royse City and 96 in attendance at the public meeting held at Rockwall.
- First District review was completed, and comments were sent to Brown & Gay for revision.
- Presentation was made at the City of Rowlett City Council work session on May 16, 2017. TxDOT, NCTCOG, and Brown & Gay representatives were present for the presentation and to answer questions from the city council members.
- Environmental Assessment process for CSJ 0009-11-241 will begin in June.
- Meeting with Bayside Development and City of Rowlett is scheduled for May 24, 2017, to discuss the potential Dalrock depressed bypass and the Bayside Intersection configuration.
- Utility conflict meeting is scheduled for May 24, 2017, with Brown & Gay and TxDOT to review potential utility relocation conflict.
- The second District review/first Design Division and FHWA submittal are anticipated on July 7, 2017.



IH 30 Corridor Study: Dalrock to Horizon			
CSJ:	0009-12-215; 0009-12-220	Schematic Approval:	January 2018
Total Project Limits:	From Dalrock to Horizon	Environmental Approval:	March 2019
Estimated construction cost:	\$255.2 million	100% Plans to Austin:	*
	0009-12-215 (from Dalrock to Horizon): main lanes widening (inside shoulder)	ROW Acquisition Begins:	March 2019
Project Description:	0009-12-220 (from Dalrock to FM 740): Construction and reconstruction of new and existing frontage roads; Horizon interchange; main lanes widening (6 to 8) from Horizon to SH 205	ROW Acquisition Complete:	March 2020
Firm:	Brown & Gay	Utility Relocations Begin:	March 2020
Key Firm Contact:	Wes McClure	Utility Relocations Complete:	March 2021
TxDOT Contact:	Grace Lo	Anticipated Ready to Let Date:	March 2021

- VE workshop held the week of February 6, 2017. TxDOT is reviewing some options recommended during the VE workshop. Meetings with cities of Rockwall, Fate, and Royse City to review the revised schematic occurred on March 3, 2017.
- Brown & Gay submitted the 60% schematic for review on April 10, 2017.
- Public meetings were held in Royse City on April 27, 2017, and City of Rockwall on May 4, 2017. There were 47 in

Rowlett

Row

attendance at the public meeting held in Royse City and 96 in attendance at the public meeting held at Rockwall.

- First District review was completed, and comments were sent to Brown & Gay for revision.
- Presentation was made at the City of Rowlett City Council work session on May 16, 2017. TxDOT, NCTCOG, and Brown & Gay representatives were present for the presentation and to answer questions from the city council members.
- Utility conflict meeting is scheduled for May 24, 2017, with Brown & Gay and TxDOT to review potential utility relocation conflict.
- The second District review/first Design Division and FHWA submittal are anticipated on July 7, 2017.

IH 30 Corridor Study: FM 740 to FM 2642			
CSJ:	0009-12-219	Schematic Approval:	January 2018
Total Project Limits:	From FM 740 to west of FM 2642	Environmental Approval:	March 2019
Estimated construction cost:	\$287.7 million	100% Plans to Austin:	*
Project lanes widening (4	Reconstruction of existing frontage roads; main lanes widening (4 to 6) from SH 205 to west of	ROW Acquisition Begins:	March 2019
	FM 2642 and various new interchanges	ROW Acquisition Complete:	Fall 2020
Firm:	Brown & Gay	Utility Relocations Begin:	Fall 2020
Key Firm Contact:	Wes McClure	Utility Relocations Complete:	Fall 2021
TxDOT Contact:	Grace Lo	Anticipated Ready to Let Date:	Fall 2021

- VE workshop held the week of February 6, 2017. Stakeholders invited to the final presentation on February 10, 2017. TxDOT is reviewing some options recommended during the VE workshop. Meetings with cities of Rockwall, Fate, and Royse City to review the revised schematic occurred on March 3, 2017.
- Brown & Gay submitted the 60% schematic for review on April 10, 2017.
- Public meetings were held in Royse City on April 27, 2017, and City of Rockwall on May 4, 2017. There were 47 in attendance at the public meeting held in Royse City and 96 in attendance at the public meeting held at Rockwall.
- First District review was completed, and comments were sent to Brown & Gay for revision.
- Presentation was made at the City of Rowlett City Council work session on May 16, 2017. TxDOT, NCTCOG, and Brown & Gay representatives were present for the presentation and to answer questions from the city council members.
- Utility conflict meeting is scheduled for May 24, 2017, with Brown & Gay and TxDOT to review potential utility relocation conflict.
- The second District review/first Design Division and FHWA submittal are anticipated on July 7, 2017.



Rockwall County Thoroughfare Plan Update

- The Rockwall County Commissioners Court approved a Professional Services Agreement with Freese & Nichols to update the county thoroughfare plan on May 23, 2017.
- ITS has contacted cities within the county for their most current thoroughfare plans and provided same to Freese & Nichols.
- Freese & Nichols is preparing for the internal project kick-off meeting.
- Request to NCTCOG for the project model run and other data needs has been made.